

VICINITY MAP

LOCATION MAP



ACTIVITY: DEADMAN ISLAND RESTORATION AND PROTECTION

APPLICANT: COASTAL BEND BAYS & ESTUARIES PROGRAM, INC.

DATE: FEBRUARY 2024

HDR PROJECT NO: 10322084

DATUM: NAVD 88

REV. DATE:

SHEET 1 OF 4

FOR COE USE ONLY

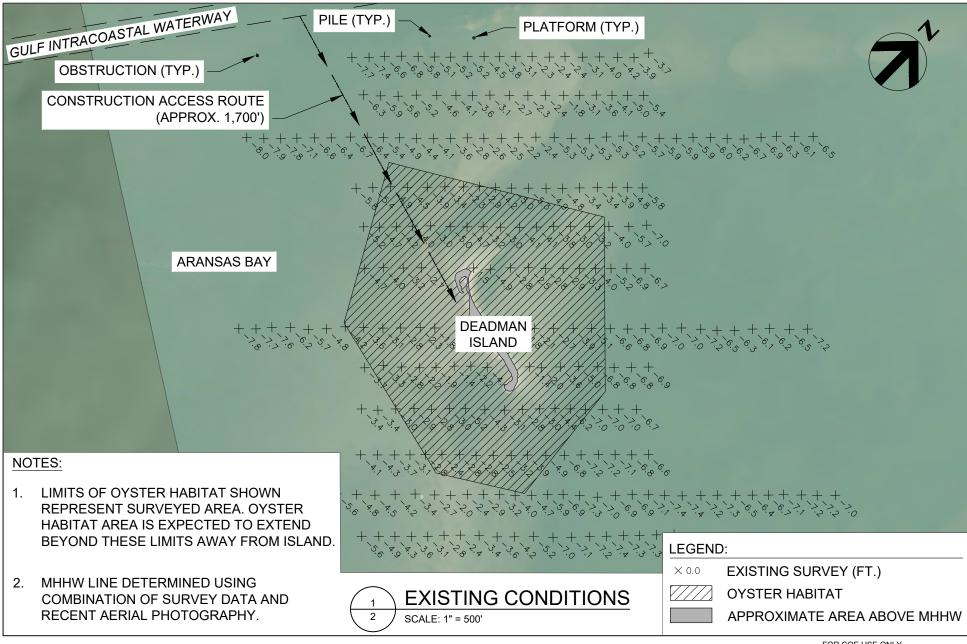
PERMIT APPLICATION NO.: ______

NAME:

SHEET___OF_

THIS DOCUMENT IS RELEASED ONLY FOR THE PURPOSE OF PERMITTING UNDER THE AUTHORITY OF PHILIP J. BLACKMAR, 126679 ON 02/2024. IT IS NOT TO BE USED FOR CONSTRUCTION OR BIDDING PURPOSES.

Sheet 2 of 4



TBPELS Firm
Registration No. F-754

ACTIVITY: DEADMAN ISLAND RESTORATION AND PROTECTION

APPLICANT: COASTAL BEND BAYS & ESTUARIES PROGRAM, INC.

DATE: FEBRUARY 2024

HDR PROJECT NO: 10322084

DATUM: NAVD 88

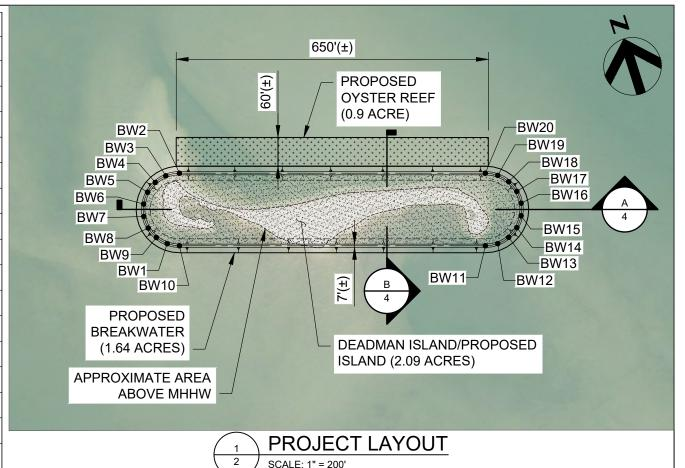
REV. DATE:

SHEET 2 OF 4

FOR COE USE ONLY
PERMIT APPLICATION NO.:
APPLICANT NAME:
SHEETOF

THIS DOCUMENT IS RELEASED ONLY FOR THE PURPOSE OF PERMITTING UNDER THE AUTHORITY OF PHILIP J. BLACKMAR, 126679 ON 02/2024. IT IS NOT TO BE USED FOR CONSTRUCTION OR BIDDING PURPOSES.

BREAKW	ATER ALIGNMENT C	OORDINATES
POINT	NORTHING	EASTING
BW1	13,213,808	2,625,255
BW2	13,213,939	2,625,328
BW3	13,213,943	2,625,299
BW4	13,213,937	2,625,274
BW5	13,213,923	2,625,252
BW6	13,213,903	2,625,236
BW7	13,213,878	2,625,228
BW8	13,213,852	2,625,228
BW9	13,213,828	2,625,238
BW10	13,213,796	2,625,278
BW11	13,213,585	2,625,879
BW12	13,213,580	2,625,905
BW13	13,213,585	2,625,931
BW14	13,213,599	2,625,953
BW15	13,213,619	2,625,970
BW16	13,213,644	2,625,978
BW17	13,213,670	2,625,978
BW18	13,213,694	2,625,969
BW19	13,213,714	2,625,952
BW20	13,213,727	2,625,929



NOTES:

- 1. PROPOSED OYSTER REEF ACREAGE INCLUDES 0.34 ACRES OF SUBMERGED BREAKWATER AND 0.90 ACRES OF PROPOSED OYSTER REEF TOTALING 1.24 ACRES OF OYSTER HABITAT.
- 2. TOTAL PROJECT FOOTPRINT IS 4.63 ACRES AND INCLUDES SAND FILL, BREAKWATER, AND OYSTER REEF.

LEGEND:

__BW1

BREAKWATER POINT

The television of the second

PROPOSED ISLAND FILL

PROPOSED OYSTER REEF



ACTIVITY: DEADMAN ISLAND RESTORATION AND PROTECTION

APPLICANT: COASTAL BEND BAYS & ESTUARIES PROGRAM, INC.

DATE: FEBRUARY 2024

HDR PROJECT NO: 10322084

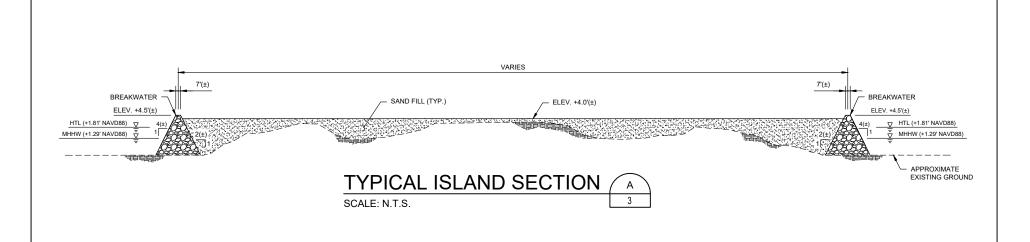
DATUM: NAVD 88

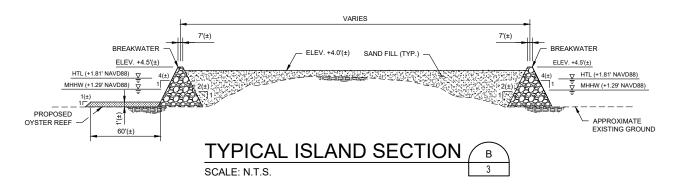
REV. DATE:

SHEET 3 OF 4

_	FOR COE USE ONLY
PERMIT APPLIC	ATION NO.:
APPLICANT NAME:	
SHEET OF	:

THIS DOCUMENT IS RELEASED ONLY FOR THE PURPOSE OF PERMITTING UNDER THE AUTHORITY OF PHILIP J. BLACKMAR, 126679 ON 02/2024, IT IS NOT TO BE USED FOR CONSTRUCTION OR BIDDING PURPOSES.





NOTES:

1. OYSTER REEF WILL BE CONSTRUCTED WITH GRADED RIPRAP FROM BARGES. RIPRAP WILL BE PLACED TO CONSTRUCT THE APPROXIMATELY 1 FT THICK RIPRAP PAD OVER THE LAYOUT SHOWN ON SHEET 3. CROSS SECTION OF PROPOSED OYSTER REEF IS SHOWN IN SECTION B.



ACTIVITY: DEADMAN ISLAND RESTORATION AND PROTECTION

APPLICANT: COASTAL BEND BAYS & ESTUARIES PROGRAM, INC.

DATE: FEBRUARY 2024

HDR PROJECT NO: 10322084

DATUM: NAVD 88

REV. DATE:

SHEET 4 OF 4

	FOR COE USE ONLY
PERMIT AP	PLICATION NO.:
APPLICANT	Г
SHEET	OF

SHEET___OF__
THIS DOCUMENT IS RELEASED ONLY FOR THE PURPOSE OF PERMITTING UNDER THE AUTHORITY OF PHILIP J. BLACKMAR, 126679 ON 02/2024. IT IS NOT TO BE USED FOR CONSTRUCTION OR BIDDING PURPOSES.